



# IBR Executive Steering Group Meeting

May 5, 2022

7:30 a.m. - 9:30 a.m.

www.interstatebridge.org

# **Closed Captions in English and Spanish**

English closed captions are available within Zoom and YouTube.

Users can follow this link to view both English and Spanish captions in a separate browser window:

https://ibr.news/captions

# Subtítulos disponible en Inglés y Español

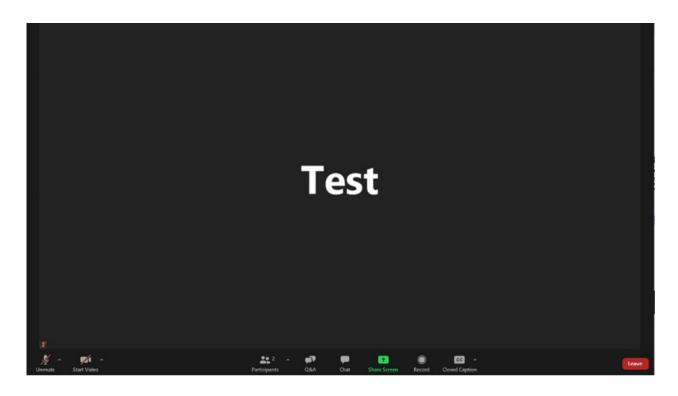
Los subtítulos en Inglés están disponibles en Zoom y YouTube.

Usuarios pueden seguir este enlace para ver los subtítulos en Inglés y Español en una ventana separada del navegador:

https://ibr.news/captions



### How to access closed captions



- 1. At the bottom middle of your screen, you should see a menu of options. If you can't see the menu, hover your mouse over the bottom middle of the screen.
- 2. Click on the "CC" icon and a separate window with captions will appear.





## **Webinar Participation Tips**

- Thank you for joining us today!
- We encourage panelists to turn on your video.
- Please keep your audio on mute when not speaking.
- ► Before speaking, please state your name and affiliation to help attendees identify who is talking.
- ▶ If you experience technical difficulties, please contact program staff at

(360) 329-6744



## **Public Input Instructions**

► There will be an opportunity to provide brief public input later in the meeting today.



- ► To submit input after the meeting:
  - Email comments to <u>info@interstatebridge.org</u> with "ESG Public Comment" in the subject line.
  - Call 888-503-6735 and state "ESG Public Comment" in your message.







# **Meeting Ground Rules**

- Honor the agenda
- Listen to understand and ask questions to clarify
- Hard on the problems, soft on the people
- Address interests and seek common ground
- Provide a balance of speaking time





# **Meeting Agenda**

Time	Topic
7:30 – 7:45 AM	Welcome, Introductions, Proposed Agenda and Updates
7:45 – 8:30 AM	Introduction of Recommended Modified Locally Preferred Alternative (LPA)
8:30 – 8:45 AM	Overview of Next Steps
8:45 – 9:15 AM	Discussion
9:15 – 9:25 AM	Public Comment
9:25 – 9:30 AM	Confirm Upcoming Meeting Topics, Next Steps, and Summary



# Welcome, Introductions, and Brief Updates from Around the Region



### **Program Administrator Update**

Defining the Modified LPA and the Role of the Executive Steering Group



# Introduction of Recommended Modified Locally Preferred Alternative (LPA)

John Willis, IBR Program Manager Lynn Valenter, CAG Co-Chair Ed Washington, CAG Co-Chair



### **Section Overview**

- Scenario Development
- Transit investments
- Hayden Island / Marine Drive interchanges
- Auxiliary Lanes
- Program recommendation and other considerations



# Identifying Scenarios



## **Scenario Development**

#### **Scenario A**

Bridge - **Replace** 

**River Crossing Auxiliary** 

Lanes - 1

System and Demand

Management - Yes

HI/MD - Partial

Transit- Light Rail

#### **Scenario B**

Bridge - Replace

River Crossing Auxiliary

Lanes - 2

System and Demand

Management- Yes

HI/MD - Full

Transit- **Light Rail** 















# **Transit Investments**



### **Preferred Transit Investment**

- ► The IBR Preferred transit investment components:
  - Mode Light Rail Transit
  - Alignment <u>I-5 Running/Adjacent</u>
  - IBR Terminus Near Evergreen
- Other components that will be studied further:
  - General station locations
  - General Park & Ride location and size
  - Operations and maintenance facility
  - System improvements to transit speed and reliability
- After a preferred transit investment is selected project components will be optimized and refined as design advances and benefits and impacts are better understood.



### **Transit Investments**

### Key Takeaways:

- A combination of Vine BRT, LRT, and express bus service utilizing Bus on Shoulder, where available, will be needed to serve identified markets and demand.
  - Transfers from other transit vehicles are the highest mode of access for all representative transit investments, highlighting the importance of connecting the existing systems.
- An LRT extension of the Max Yellow Line from Expo Center into Vancouver best integrates existing transit investment in the region.
  - LRT allows for preservation of the C-TRAN Vine and express bus current and future system while providing convenient connections to new LRT stations.
- Capacity on LRT options allows the program to maximize trips.
- LRT provides more competitive travel time compared with trips that require a transfer at Expo.
- LRT investments improve access to jobs to a greater degree than BRT alone.
- LRT is more competitive for FTA discretionary funding.



### **Transit Investments**

#### Additional Considerations:

- Evergreen terminus has fewer potential property impacts and connects directly to the downtown library, the Historic Reserve, jobs, services, and amenities.
- Evergreen terminus maximizes transfer opportunities given direct connections to several local routes as well as planned BRT routes.
- The City of Vancouver has worked with C-TRAN to design robust station environments for the Vine system on Broadway and Washington in the Central Business District.
- The City of Vancouver has seen substantial growth in the Waterfront District as planned for in the Waterfront Development Plan.



### Transit Investments - What We've Heard

### Community Advisory Group Feedback:

 Overall, Community Working Groups were supportive of HCT options, with many preferring LRT or a combined LRT/BRT option.

### Equity Advisory Group Feedback:

- Equity-priority communities expressed high interest in accessible and dependable transit options, including:
  - Desire for multiple transportation options that are efficient, reliable, and user-friendly.
  - Support for infrastructure that promotes HCT and low-stress active transportation options.



### Transit Investments - What We've Heard

#### Community Survey Feedback:

- Overall support for implementation of a HCT system, with noted interest in LRT specifically.
- Desire for greater connectivity from Clark County into Portland and the regional transit system.
- Travel time ranked as most important transit priority.
- Highest preferences for potential transit stations located at or near Vancouver Waterfront, Clark College, Expo Center, Hayden Island, Vancouver Library (Evergreen).

#### Community Opinion Polling Results:

- There is strong support among residents in the entire region and solid majority support throughout Clark County for the concept of extending the Max Yellow Line from Expo Station to Vancouver in a dedicated space across the new I-5 bridge.
  - 79% of total respondents strongly or somewhat support light rail across the bridge:
    - Portland Metro Area (OR): 84%
    - City of Portland: 90%
    - Clark County: 61% (Clark County excluding Vancouver: 57%)
    - City of Vancouver: 69%



# Hayden Island / Marine Drive Interchanges



### Hayden Island/Marine Drive Design Assumptions

- North Portland Harbor bridge replacement
- Local auto access bridge between North Portland and Hayden Island
- Local pedestrian/bicycle connections with shared use path
- High-Capacity Transit station on Hayden Island





# Program Recommendation: Hayden Island/Marine Drive Interchange





# Hayden Island/Marine Drive Interchange: Partial Interchange

### Key Takeaways:

- Smaller footprint over North Portland Harbor.
- Fewer floating home impacts.
- Smaller scale/complexity of I-5 over Hayden Island provides higher quality experience for active transportation and transit access on east-west streets.
- Hayden Island vehicle/freight access to/from Portland via local roads and I-5 ramps that cross under Marine Drive.
- Hayden Island vehicle/freight access to/from Vancouver via Jantzen Drive I-5 ramps.



# Hayden Island/Marine Drive Interchange: What We've Heard

### Community Advisory Group Feedback:

- Preference for option with smallest footprint over Hayden Island.
- Important to consider freight needs.
- Consider active transportation safety and access.

### Equity Advisory Group Feedback:

- Screening summary demonstrates that equity was incorporated into the process. However, it is difficult to understand all the information and tradeoffs.
- Crucial to focus on the **human experience** and impact.
- **Wayfinding** signage needs to be a priority given the complexity.



# Hayden Island/Marine Drive Interchange: What We've Heard

### Community Survey Feedback:

- Prioritized congestion relief on I-5 near Hayden Island, safe intersections and road improvements, and convenient access to services, shopping, and restaurants.
- Survey respondents who indicated they live in Washington were more likely to prefer direct access to Hayden Island.
- Oregon residents more likely to prefer island access via Marine Drive and local access bridge.

### Community Opinion Polling Results:

- Oregon residents drive to Hayden Island only a few times a year, if at all. They don't express much interest in what happens regarding the highway interchange options.
- Washington residents are more likely to drive to Hayden Island and are more likely to be interested in the highway interchange options.



# **Auxiliary Lanes**



### What are Auxiliary Lanes?

Ramp-to-ramp connections to facilitate acceleration and deceleration, weaving, merging, and diverging for automobiles and trucks between two or more interchanges.

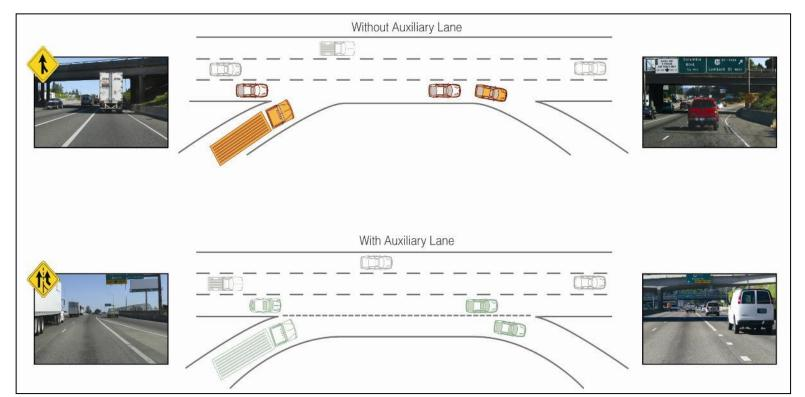
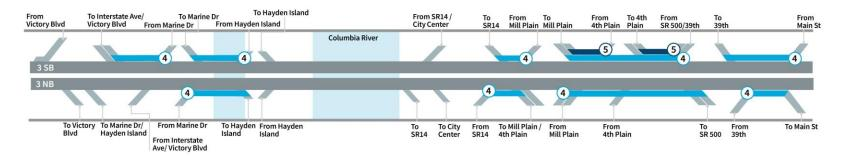


Figure shows typical highway Merge and Diverge Conditions, with (top) and without (bottom) an auxiliary lane.



## **IBR Program - Auxiliary Lane Options**

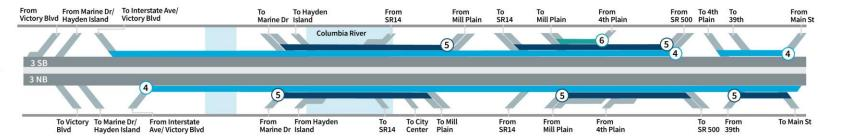





From Marine Dr/ To Interstate Ave/ To Hayden From To 4th From Victory Blvd Hayden Island Victory Blvd Marine Dr Island SR14 Mill Plain SR14 Mill Plain 4th Plain SR 500 Plain Main St 1 Auxiliary Lane To Victory To Marine Dr/ From Interstate From Hayden To City To Main St SR 500 Hayden Island Ave/ Victory Blvd Marine Dr **SR14** Mill Plain 4th Plain 39th

All options, have 3 lanes thru traffic Northbound and Southbound

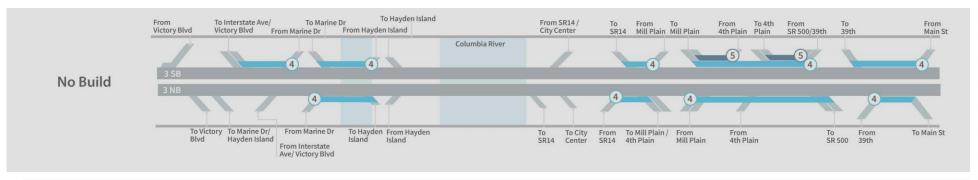
#### 2 Auxiliary Lane

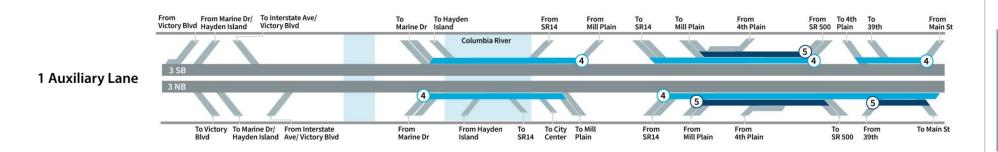




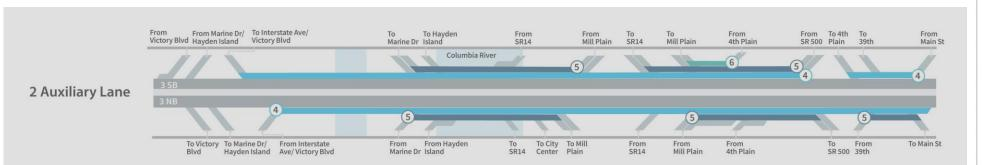



# **IBR Program - Auxiliary Lane Options**





All options, have 3 lanes thru traffic Northbound and Southbound







## **Auxiliary Lanes**

#### ► Benefits of one auxiliary lane compared to 2045 No Build:

- Travel time improvements:
  - SB AM travel time is reduced by 3 minutes (5% faster) between I-5/I-205 split and I-405.
  - NB PM travel time is reduced by 11 minutes (30% faster) between Broadway Ave and SR-500.
- Reduces overall congestion:
  - While congestion is similar in the AM/PM peak, there are off-peak benefits, including weekends.
  - Less diversion to local streets.
  - Faster congestion recovery from crashes and incidents.
  - Decrease in crashes, improving safety.
- Mode shift—daily transit share is expected to increase from 7% in No Build to 11% in the Build.
- Fewer lane changes required (i.e. lane balance).
- Climate—GHG reduction due to less congestion, VMT reduction, mode shift, and tolling.
- Large safety improvements:
  - Lane widths to allow for current vehicle widths, turning, and comfort.
  - Fewer sideswipe crashes.
  - Full shoulders to recover from breakdowns and allow for emergency vehicle access and Bus on Shoulder.
  - Improved visibility.
  - No bridge lifts.



## **Auxiliary Lanes – What We've Heard**

### Community Advisory Group Feedback

- The option that maximizes capacity and minimizes congestion
- 2 auxiliary lanes seems like the right decision
- Combined with transit considerations, 1 auxiliary lane is appropriate
- 2 auxiliary lanes addresses congestion and is the best value
- Congestion and safety are major CAG values and priorities, having auxiliary lanes addresses these priorities

### Equity Advisory Group Feedback

- Want to understand differences in property impacts & displacements between 1 and 2 aux lanes
- Both travel time and environmental impacts are important from an equity standpoint
- Consider projected demographic changes



## **Auxiliary Lanes – What We've Heard**

### Community Survey Feedback:

- Desire to both relieve congestion and reduce greenhouse gas emissions.
  - Mixed feedback on the number of lanes (some want to see the number of lanes increased, other do not due to environmental concerns).
- Concern around potential impacts to residences, businesses, and neighborhoods.

### Community Opinion Poll Results:

- Large majorities of support overall, with one auxiliary lane receiving slightly more support than the two auxiliary lane option:
  - 85% of total respondents strongly or somewhat support the one auxiliary lane option.
  - 74% of total respondents strongly or somewhat support the two auxiliary lane option.
  - After hearing potential tradeoffs, respondents tended to favor the two auxiliary lane option by a slim majority:
    - Clark County residents were more likely to select the two auxiliary lane option.
    - Oregon residents were more split with the two auxiliary lane option slightly more preferred by those living outside of Portland city limits.







# Community Advisory Group LPA Component feedback



### **CAG** transit feedback

### Funding

- A tolling program needs to be equitable
- Federal funding should be utilized & if there are "strings" to federal funding, program needs to be transparent
- Total cost and funding for the bridge matters, but CAG does not have enough information available to make recommendations at this time. We look forward to learning more

### High-capacity transit

- Single seat rides and efficiency is important
- Service reliability should be a priority
- Light rail into Vancouver should be a priority
- A hybrid light rail and bus system should be considered



### CAG ramp to ramp connections feedback

- CAG would prefer an option that will do no further harm, and not sacrifice community and cultural resources and wants to ensure potential impacts are being measured and analyzed
- ▶ What are the safety constraints and trade-offs for merging lanes vs. auxiliary lanes
- The option with the smallest impact to property on Hayden island is most desirable
- User operation of auxiliary lanes could cause confusion and complications
- 2 auxiliary lanes seems like the right decision
- Combined with transit considerations, 1 auxiliary lane is appropriate
- Congestion and safety are major CAG values and priorities, having auxiliary lanes addresses these priorities
- Southbound a.m. traffic congestion is not improved with 1 or 2 auxiliary lanes. Finding a solution to this is important
- 2 auxiliary lanes addresses congestion and is the best value





# Questions or Feedback?







# Thank you!



# Program Recommendation



# **Scenario Development**

#### **Scenario A**

Bridge - **Replace** 

**River Crossing Auxiliary** 

Lanes - 1

System and Demand

Management - Yes

HI/MD - Partial

Transit- Light Rail

#### **Scenario B**

Bridge - Replace

River Crossing Auxiliary

Lanes - 2

System and Demand

Management- Yes

HI/MD - Full

Transit- **Light Rail** 















#### **IBR Recommendation: Modified LPA**

Hayden Island/ Marine Drive:

**Partial** Interchange

Transit:

**Light Rail to Evergreen near** 1-5

**River Crossing Auxiliary Lanes:** 

Variable Rate Tolling:

Yes

Partial Interchange Summary

Hayden Island Drive local-only trips and Tomahawk Island Drive extension increase Hayden Island east-west connectivity



Smaller interchange leaves space for a comfortable pedestrian environment and opportunities for open space

Addresses safety and congestion by improving active transportation, adding shoulders, increasing lane widths and improving ramp merges

Benefits of Expanding LRT from **Expo to Evergreen** Stations\* 3,000+ Residents are within a half mile walk **26**% BIPOC Low-income \*Includes the existing Expostation and 3 new stations

#### Equity - Jobs Accessible via Transit (% increase)\*

General

**BIPOC** 

income

People w/ disabilities

\*Increase in jobs accessible from the program area within a 45 minute midday transit ride. Percent increase determined by adding LRT Expo to Evergreen compared to 2045 No Build.

#### Climate - GHG Reduction\*

metric tons/year or the equivalent of



7,000

homes' electricity for one year

miles driven by gas

powered car

\*GHG reduction is an estimate calculated from the displacement (or avoidance) in the shift from cars to transit.

#### Strategies to Combat **Climate Change**

- Demand Management, including Variable Rate Tolling (tolling will consider price reductions for low-income users and low-carbon vehicles)
- Increase traffic operation efficiencies (ramp metering and auxiliary lanes)
- Mode shift from cars to active transportation and transit
- Low-carbon emission construction strategies



# Other Components of the Recommended Modified LPA

- Current I-5 bridge replacement with a seismically sound bridge with three through lanes northbound and southbound.
- Prioritizing a comprehensive transit network.
- Safe and comfortable active transportation.
- Replacement of the North Portland Harbor Bridge with three through lanes, northbound and southbound.
- Assumption that Variable Rate Tolling will be used for funding, such as constructing the program, managing congestion, and improving multimodal mobility within the I-5 corridor.
- Improvements to additional interchanges within the program corridor.



## **Developing Program Commitments**

- Identifying a Modified LPA provides an important foundation for what to study in the federal environmental review process.
- The program is developing a draft list of additional work that will need to be part of considerations moving forward.



# Next Steps



## **Near Term Timeline**

#### ► May 10 – June 14

 IBR recommended Modified LPA briefing and discussion at program partner boards, councils, and commissions.

#### May 19/20

 ESG (5/19) and BSLC (5/20) meet to hear ongoing feedback on the recommended Modified LPA and discuss program considerations.

#### ▶ June 16/17

 ESG (6/16) and BSLC (6/17) meet to review initial feedback from boards/councils/commissions and confirm Modified LPA language to move forward for board/council/commission action.

#### ▶ June 22 – July 13

- Program partner boards/councils/commissions endorse the Modified LPA.

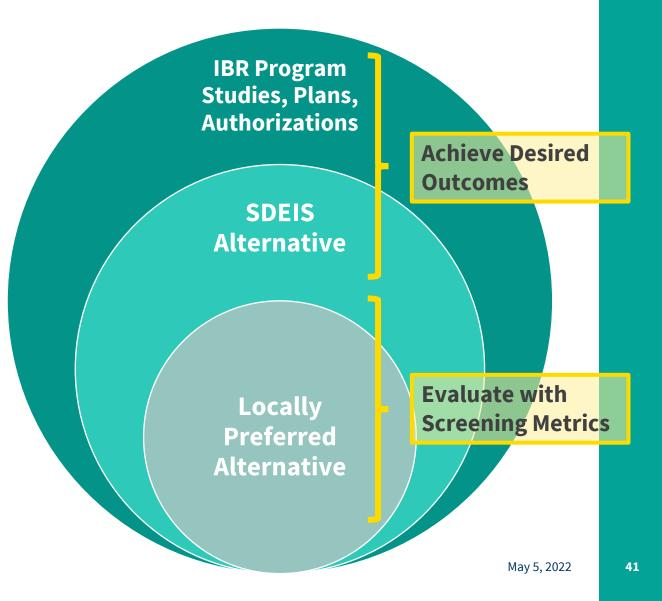
#### July 21

- ESG meets to consider adoption of the Modified LPA.
- BSLC meets to consider and respond to the Modified LPA.



# **Next Steps – How They Fit Together**

- Program requires numerous studies, plans, analyses, authorizations, etc.
- ► Supplemental Draft Environmental Impact Statement (SDEIS) is a study where benefits and impacts of the Modified Locally Preferred Alternative will be evaluated for public review and comment.
  - A Locally Preferred Alternative (LPA) identifies the foundational elements of the alternative to be studied in the SDEIS process.





## **Timeline Beyond Summer 2022**

#### Late 2022 through 2023

- Updates to the Conceptual Finance Plan once details of the Modified LPA are confirmed.
- Additional tolling and funding discussions as part of the 2023 legislative sessions.
- Anticipate applying for federal grant funding opportunities in 2023.

#### Ongoing through 2024

- Additional analysis and continued community engagement as part of the federal environmental review process.
- Additional development of design details such as bridge type, active transportation facilities, transit details, etc.
- Construction anticipated to begin by late 2025





# Questions or Guidance?

► Are you ready to take this Program Recommendation to your Boards, Councils and Commissions to get feedback?



# **Public Comment**



## **Comment Instructions**

#### To make a verbal comment:

- If you have joined by Zoom, click "Raise Hand."
- ▶ If you have joined by phone, press \*9 to raise your hand.
- ► The facilitator will call on participants. You will receive an "unmute" request. Please accept it. If you are commenting by phone, dial \*6 to unmute.
- ▶ Please provide your name and affiliation.
- Attendees will be allocated up to 2 minutes for public comment depending on the number of commenters up to a total of 10 minutes.

If we run out of time and you have not had a chance to speak, you can still provide comments after the meeting.







### **Comment Instructions**

#### To submit comment after the meeting:





- Fill out the comment form on the program website or email your comments to info@interstatebridge.org with "ESG Public Comment" in the subject line.
- ► Call 888-503-6735 (toll-free) and state "ESG Public Comment" in your message.
- ▶ All written comments must be received prior to 48 hours in advance of each upcoming meeting in order to be distributed to ESG members. Comments received after that point will be distributed to members in advance of their next meeting. All comments are posted on the IBR website.



# Confirm Upcoming Meeting Topics, Next Steps, and Summary



## **Confirmation of Upcoming Meetings Topics**

- ESG Meeting May 19 from 10:00am 12:00pm
- ► ESG Meeting June 16 from 10:00am 12:00pm







info@interstatebridge.org 360-859-0494 or 503-897-9218 888-503-6735 https://www.interstatebridge.org

Follow us on social: @IBRprogram











# Thank you!